

August 2023

London Luton Airport Expansion

Planning Inspectorate Scheme Ref: TR020001

Volume 5 Environmental Statement and Related Documents

5.02 Appendix 14.7 Accurate Visual Representations - Representative Viewpoints 10B, 13, 14, 17, and 17A

Application Document Ref: TR020001/APP/5.02

APFP Regulation: 5(2)(a)



The Planning Act 2008

The Infrastructure Planning (Applications: Prescribed Forms and Procedure) Regulations 2009

London Luton Airport Expansion Development Consent Order 202x

5.02 ENVIRONMENTAL STATEMENT APPENDIX 14.7 ACCURATE VISUAL REPRESENTATIONS – VIEWPOINTS 10B, 13, 14, 17, 17A

Regulation number:	Regulation 5(2)(a)
Planning Inspectorate Scheme Reference:	TR020001
Document Reference:	TR020001/APP/5.02
Author:	Luton Rising

Version	Date	Status of Version
Issue 01	February 2023	Application issue
Revision 01	April 2023	Amended following section 51 advice
Revision 02	August 2023	Additional submissions (updated in response to Rule 9 letter)

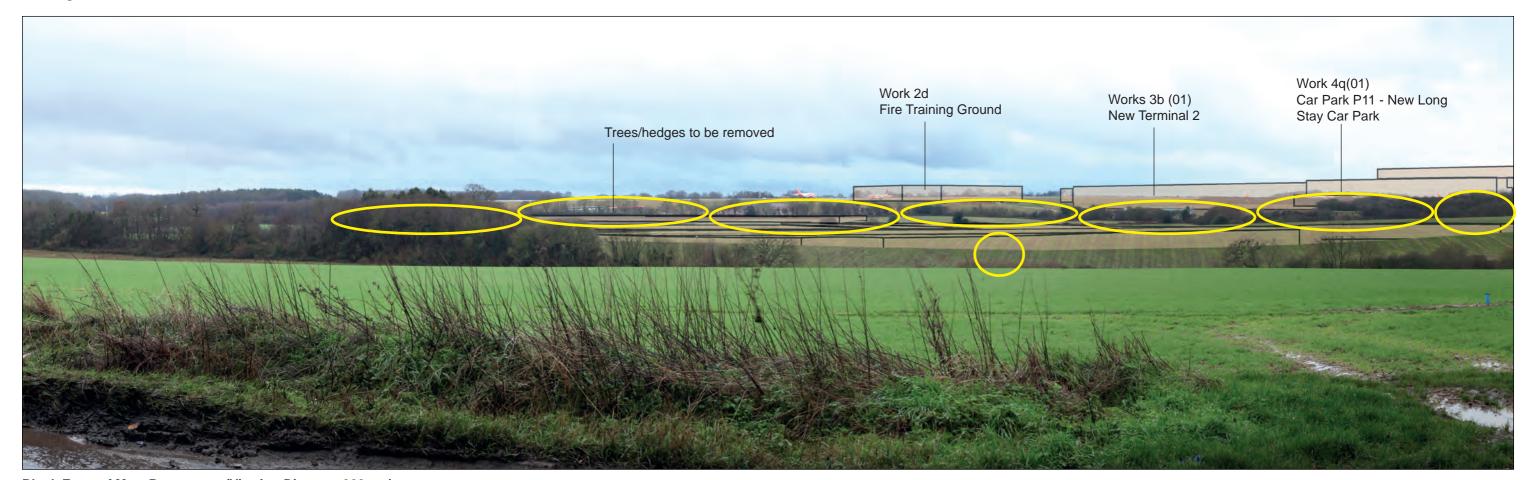
LEGEND



Note: Retained trees and hedges are not annotated, this is to ensure that the Representative Viewpoints are as legible as possible.



Existing View



Block Form of Max. Parameters (Viewing Distance 300mm)



Existing View



Block Form of Max. Parameters (Viewing Distance 300mm)

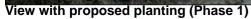


View with proposed planting (Phase 1)



View with proposed planting (Phase 2a)









View with proposed planting (Phase 2b)

Representative Viewpoint 10B : Footpath (Offley 01)

Work 4q(01)
Car Park P11 - New Long Stay Car Park

Accurate Visual Representation based on winter viewpoint photography.

Refer to Appendix 14.6 of this ES [TR020001/APP/5.02] for corresponding viewpoint information.



View with proposed planting (Phase 2b)




Existing View



Block Form of Max. Parameters (Viewing Distance 300mm)

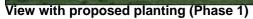


Existing View



Block Form of Max. Parameters (Viewing Distance 300mm)







View with proposed planting (Phase 2a)



View with proposed planting (Phase 1)






View with proposed planting (Phase 2b)



View with proposed planting (Phase 2b)




Existing View



Block Form of Max. Parameters (Viewing Distance 300mm)



Existing View




Wireline of Max. Parameters (Viewing Distance 300mm)



Wireline of Max. Parameters (Viewing Distance 500mm)



Existing View



Wireline of Max. Parameters (Viewing Distance 300mm)



Wireline of Max. Parameters (Viewing Distance 500mm)